GLOBOLAKES – ROLE OF THE UK ENVIRONMENT AGENCIES

JAN KROKOWSKI



BRENDA WALKER



BILL BRIERLEY



Overview

- UK Agencies
- Drivers
- Types of monitoring
- Classification
- Regulatory Involvement
- Applications / Challenges





Environment Agency

Environment Agency

(of England and Wales)

- Area = $151,174 \text{ km}^2$
- Population = 54.175 million
- Land Use:

70% agriculture (~26% crops, ~37% grazing)

21% urban

9% other

WFD water bodies (WBs)

5818 river WBs ~55102.5 km in length

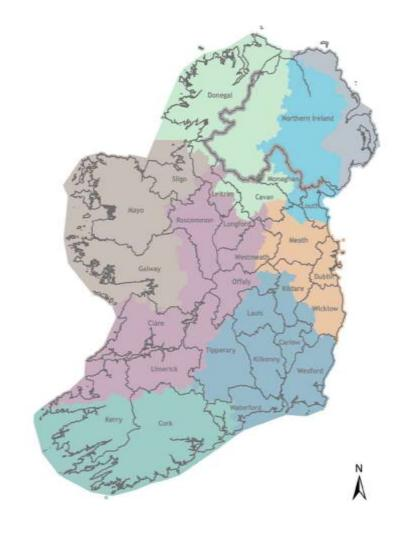
742 lake WBs ~329.3 km²

EA staff ~12,000



Northern Ireland

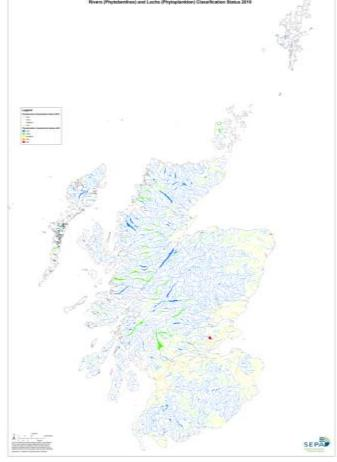
- Area = 13,843km²
- Population =1.81 million
- 6.2% urban
- 55% farmed
- Largest Lake is Lough Neagh at 383 km²
- Number of lochs with surface area >0.02km² 208
- NIEA staff ~652 (end March 2012)







- Area = $78,000 \text{ km}^2$
- Population = 5 million
- 2% urban
- 6% prime agricultural land
- 26% covered by natural heritage designations
- Longest river is River Tay at 193 km
- Number of lochs with surface area >0.01km² 25,615
- SEPA staff ~1200 (end March 2012)



Role of Agencies

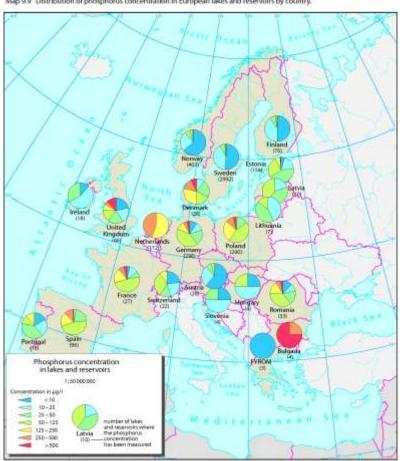
- Protect the environment and human health
- Promote sustainable development
- Regulate activities that cause pollution
- Monitor and report on the quality of the environment

Agencies drivers

- Legislative EU Water Framework Directive, EU Nitrates Directive and EU Urban Wastewater Treatment Directive
- Analysis of pressures including eutrophication, acidification, hydromorphological alterations, non-native invasive species
- Monitoring to assess current status of waterbodies
- Evidence gathering to inform Programmes of Measures using a catchment based approach
- Lake restoration projects

Eutrophication is a key pressure

Map 9.9 Distribution of phosphorus concentration in European lakes and reservoirs by country.



- Eutrophication remains a key issue for lakes in most of Europe
- Most severe in central Europe including much of UK

Source: https://www.eea.europa.eu

Regulatory Involvement

- Strategic opportunity
- Development of new approaches, new technologies
- Improve understanding of lake ecosystem functioning and responses
- Useful for development of operational tools for early-warning monitoring of algal blooms
- Help to understand lake responses to impacts, climate change, land-use etc.

Cyanobacteria

- WFD driver phytoplankton
 - bloom frequency and intensity
- Monitor and manage risks
 - Cyanobacteria risk to human health
 - many examples of human illness and animal

poisonings in UK and worldwide







Compalled by the Scattal Covernment Health and Social Care Strendonsters
The Girms Algar Monthing Cong.
The S

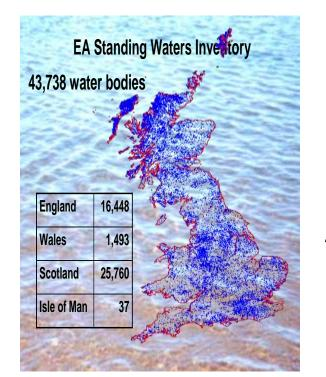


Guidelines for safe recreational water environments



Scale of the problem

- No comprehensive network for monitoring blooms in lakes
- National events cancelled

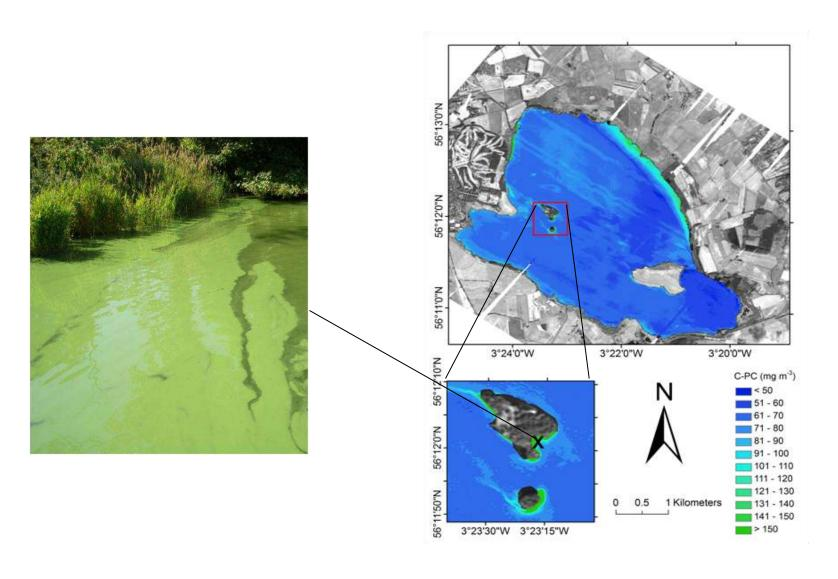






Across UK, 1/3 ad-hoc samples contain cyanobacteria >thresholds

State of the Art



Collaborative pilot project

Freshwater Biological Association

- New Remote sensing techniques
 - Stirling University & Plymouth Marine Laboratory
- Volunteer monitoring/Citizen Science developing new networks – Freshwater Biological Association, Wildlife Trusts & public



 Utilising detailed Environment Agency from WFD monitored lakes





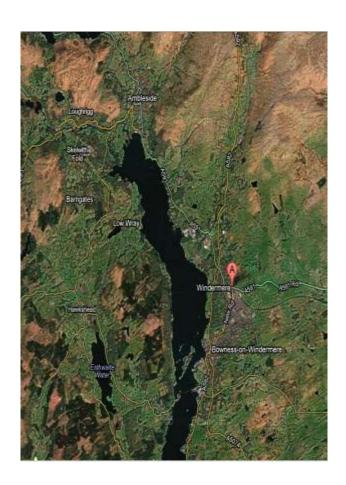






Volunteer monitoring – where and what ?

- Windermere, Bassenthwaite and Derwentwater
 - 2 sites per lake
 - standard length of shore
- Visited at least once per week
 - visual inspection & white stick test
 - photos taken
 - sample taken if bloom suspected & forwarded to FBA
 - record sheet completed and submitted to FBA



Marine application

- Environment Agency AlgaRisk model
 - Used operationally
- SEPA
 - Used operationally in Montrose basin
 - WFD macroalgal blooming, salt marsh and sea grass monitoring
 - Unmanned aerial vehicle

NEODAAS portal helpful for marine phytoplankton

spot sampling in context

- NIEA
 - Telepresence ROV
 - Aerial drones



Future...

Now...



ENVISAT
Polar orbiting at ~800 km altitude
Images whole
globe in 1-3 days



